

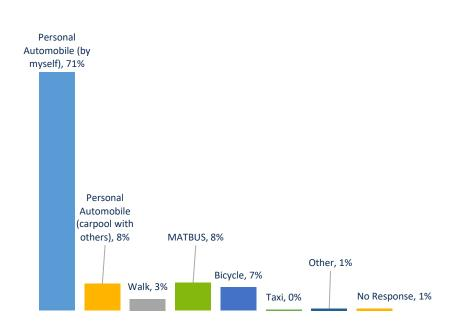


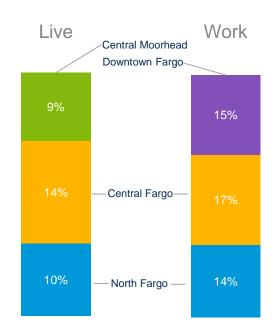
Metro Grow Survey Analysis

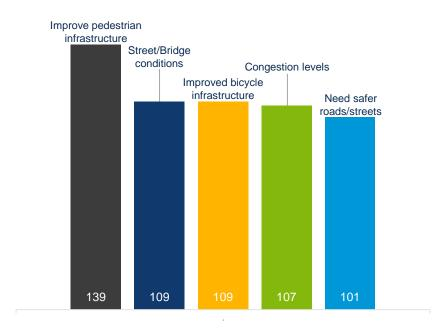




287 respondents provided information about transportation preferences & living/work locations







Top Transportation Issues

Survey Distribution



Facebook

• Run time: 11/8-11/9

• Reach: 1,437


• Link clicks: 12

Cost per click: \$2.08

• Engagements: 65

Email Distribution

- MATBUS
- City of Horace
- NDDOT
- City of Fargo FargoStreets



Events

Pop-up events

- Downtown Street Fair
- Dilworth Loco Daze
- Red River Market
- Greater Moorhead days –
 Bridge Bash
- Bean Days
- WestFest
- Cruise Night

Open houses

Moorhead:10/24

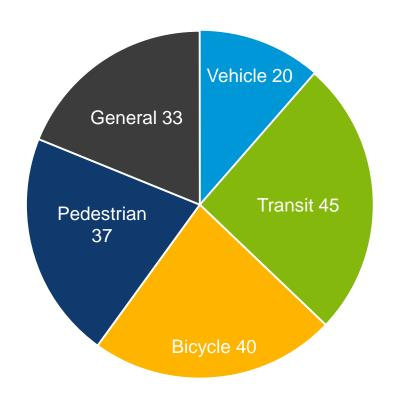
West Fargo: 10/25

Open-Ended Feedback



- 175 Open Ended Responses
- 62% of Surveys Provided Comments
- Many were about one specific mode, others were more general

Vehicle	20
Transit	45
Bicycle	40
Pedestrian	37
General	33

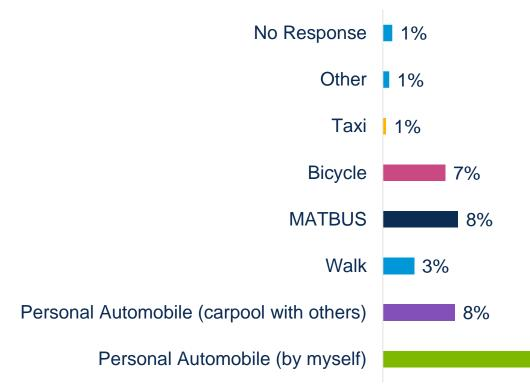


Comments by Travel Mode

How do People in your household most often travel to work, school, and shopping?



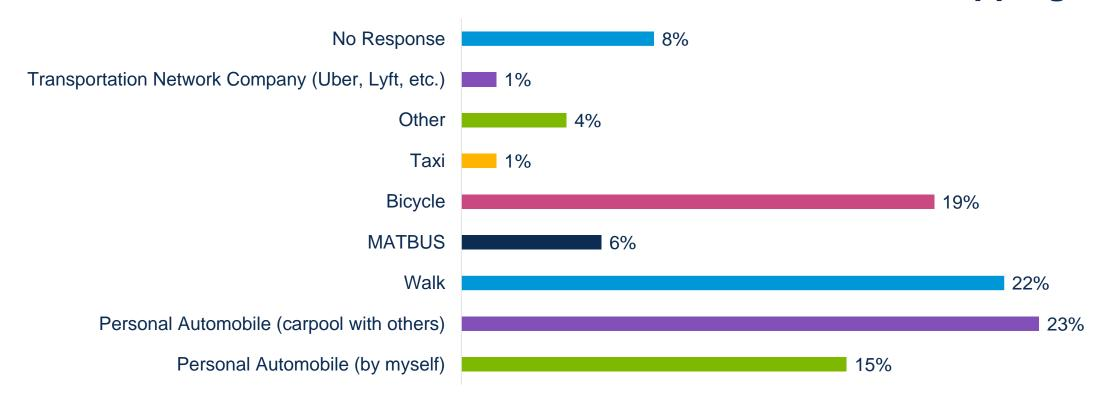
Most Common - Travel Mode to Work, School & Shopping







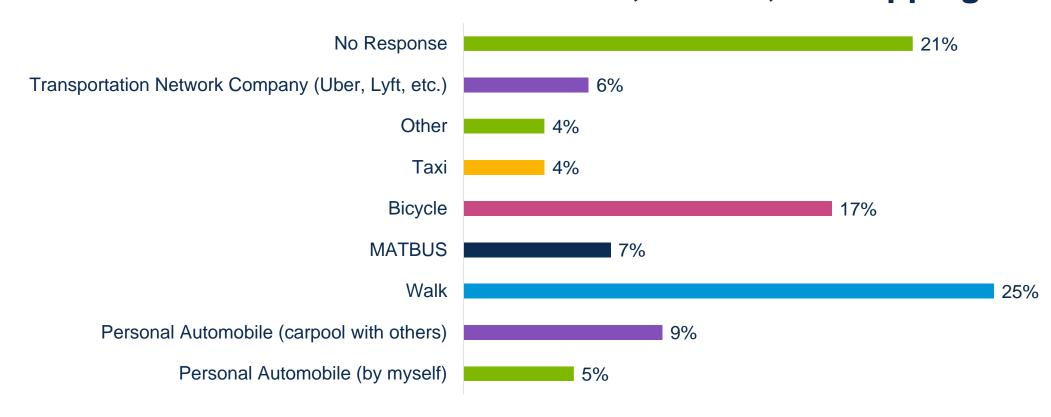
Second Most Common - Travel Mode Work, School, & Shopping



How do People in your household most often travel to work, school, and shopping?

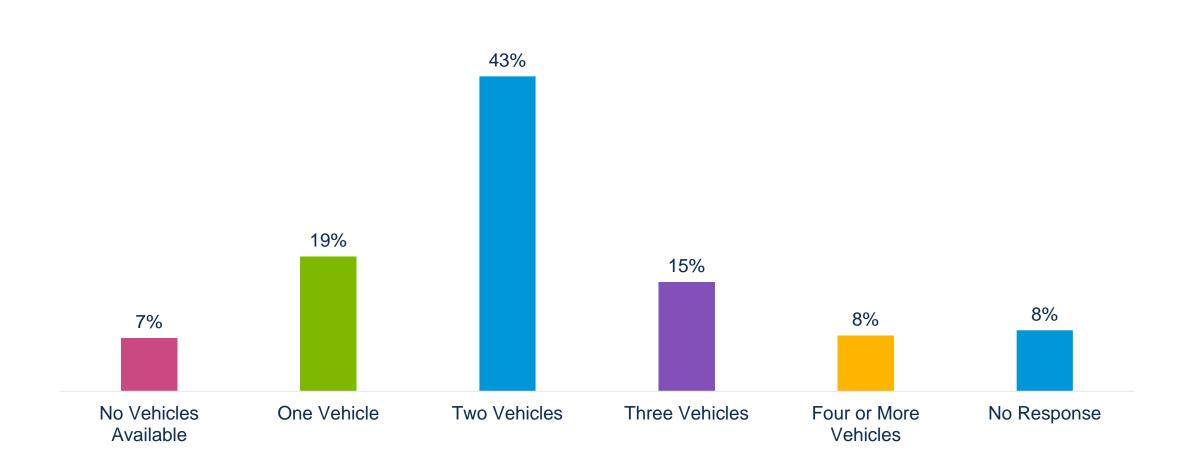


Third Common - Travel Mode to Work, School, & Shopping



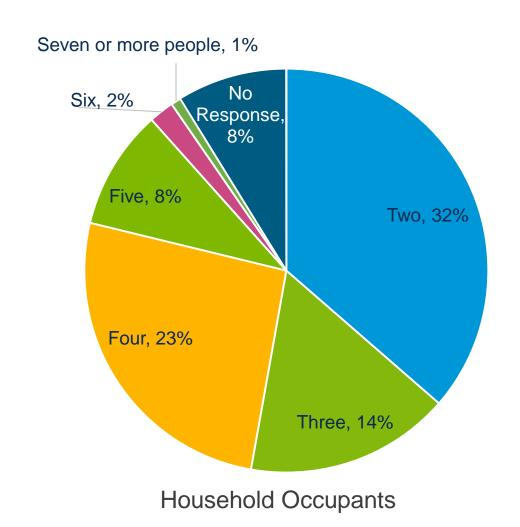
Number of personal vehicles are kept at your residence for the use of household members?

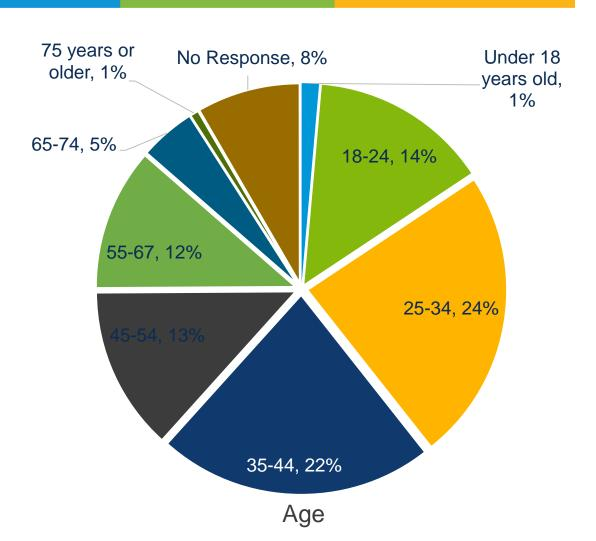




Household Demographics

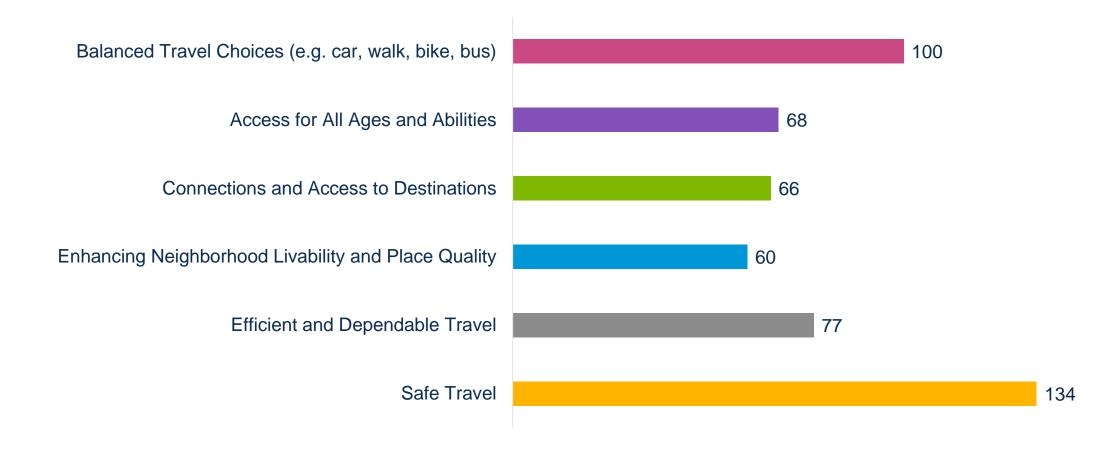


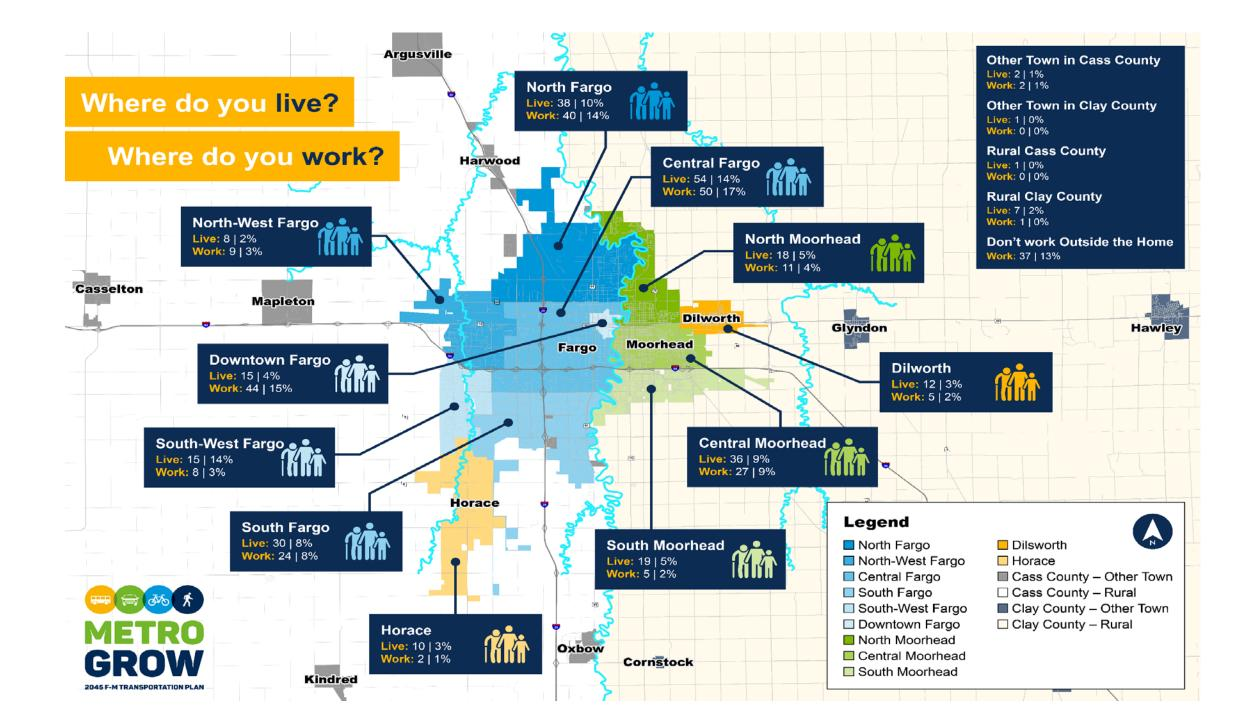




Fargo-Moorhead Transportation System Important Transportation Characteristics







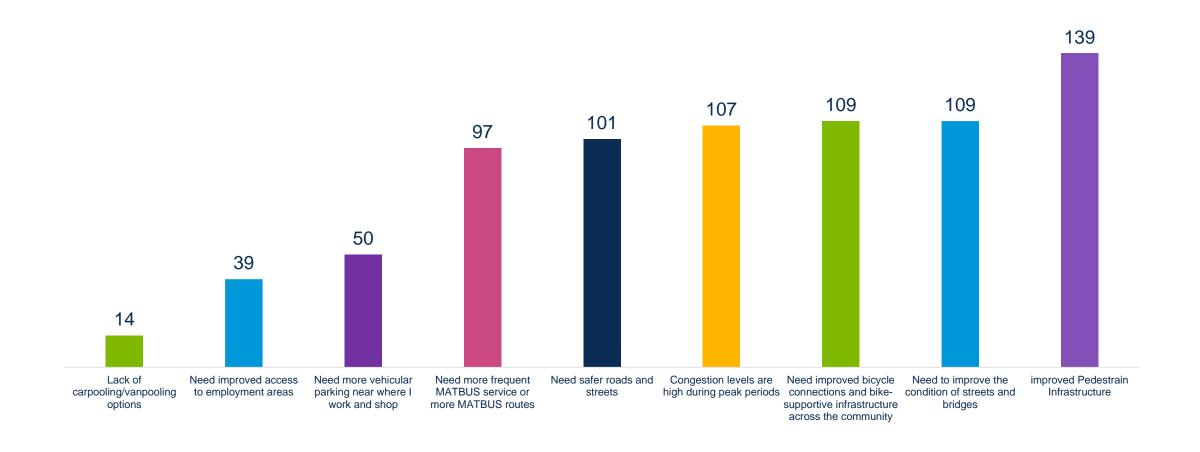
Top Six Live — Work Combinations in Survey



- Live and Work in Central Fargo
- Live and Work in North Fargo
- Live in Central Fargo, Work in Downtown Fargo
- Live in Central Fargo, Work in North Fargo
- Live in North Fargo, Work in Central Fargo
- Live and Work in South Fargo

Top three transportation issues or problems in the Fargo-Moorhead Area?











Example Survey Comments



- A better skyway system downtown like Des Moines would help
- Access to bus service to place of employment- Industrial Park, etc.
- Add more bridges over the river and interstates.
- Affordable senior rides
- Bike trails on quiet streets not busy streets
- Build a fast transit rail
- Closer bus stops. Mine is too far to walk to get bus
- Create and maintain sidewalks and pedestrian ways especially in winter!
- Downtown parking
- EV charging
- I would like to see more MATBUS stops being put up
- Improve the quality of our infrastructure while reducing costs. Narrow down streets, add public art, add street trees, improve transit signage and amenities, decrease bus headway wait times
- Minnesota plans for expanded commuter rail
- More investment in Public transportation strategies
- More metro and bus. Also bus schedules and stops should be VISIBLE and available. On the stop it should say which bus stops there and a list of the stops it does
- More parking if possible
- More River Crossings

Three characteristics that your neighborhood and community would like to see in the future?



